DISPLACEMENT TRACKING MATRIX — NIGERIA **EMERGENCY TRACKING TOOL (ETT)**

SUMMARY OF MOVEMENTS IN BORNO, ADAMAWA AND YOBE STATES, 22 – 28 April 2024



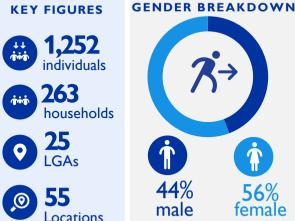
DASHBOARD: 377

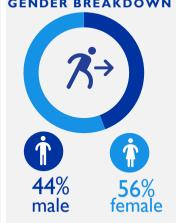
DATA COLLECTION: Week 17, 2024

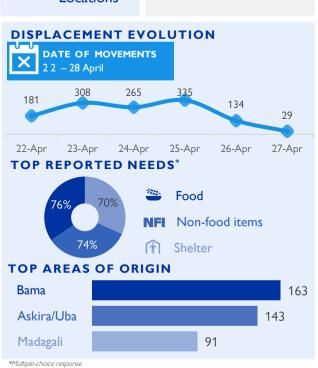
DATE OF PUBLICATION: 3 May 2024

OVERVIEW OF DISPLACEMENTS NIGERIA NIGER Jigawa CAMEROON 1 - 50 101 - 200 Hard to reach I GAs - I GA Boundary

This map is for illustration purposes only. Names and boundaries on this map do not imply official endorsement or acceptance by ION







METHODOLOGY

The DTM Emergency Tracking Tool (ETT) is deployed to track and collect. information on large and sudden population movements, provide frequent updates on the scale of displacement and quantify the affected population when needed. As a sub-component of the mobility tracking methodology in Nigeria. ETT utilizes direct observations and a broad network of key informants to capture the best estimates of the affected population per location, enabling targeted humanitarian response planning.

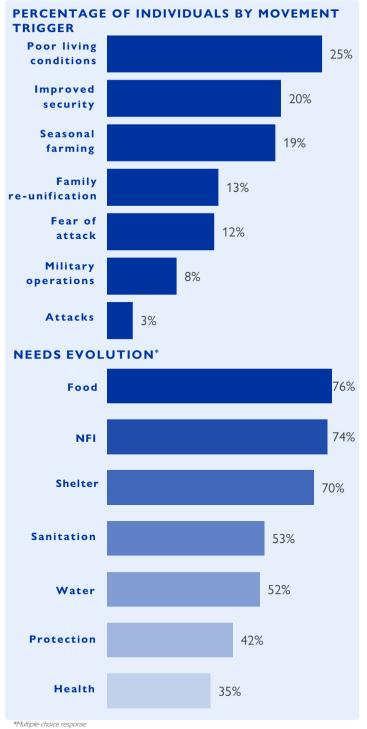
LIMITATIONS

The ETT figures reported are not cumulative of all the affected persons thus far but rather provide a snapshot of the current displacement situation on the date indicated. The data and information reported on this dashboard are related solely to the movements caused by the triggers on page two between 22 – 28 April.

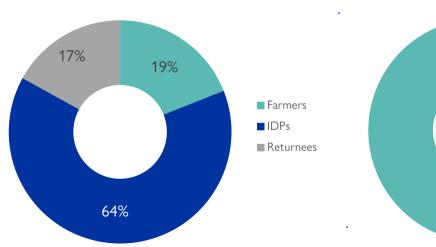
ALERT SUMMARY

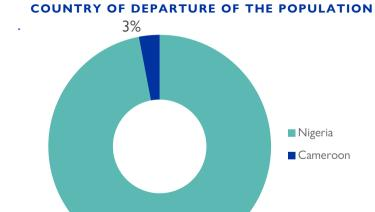
Between 22 and 28 April 2024, a total of 1,252 new arrivals were recorded at locations in Adamawa and Borno states. The new arrivals were recorded at locations in Askira/Uba, Bama, Biu, Damboa, Gubio. Gwoza, Hawul, Kaga, Kala Balge, Konduga, Monguno and Ngala Local Government Areas (LGAs) of the most conflict-affected Borno State, and in Fufore, Gombi, Guyuk, Hong, Lamurde, Madagali, Maiha, Mayo-Belwa, Michika, Mubi North, Song, Yola North and Yola South LGAs of Adamawa State.

ETT assessments identified the following movement triggers: poor living conditions (309 individuals or 25%), improved security (250 individuals or 20%), seasonal farming (242 individuals or 19%), family re-unification (160 individuals or 13%), fear of attack (154 individuals or 12%), military operations (100 individuals or 8%) and attack (37 individuals or 3%).









97%

NEW ARRIVALS SCREENING BY NUTRITION PARTNERS

140 MUAC

Red: 11

Children (6 – 59 months)

Screened for malnutrition. Category of screened children.

Between 22 and 28 April 2024, an exhaustive nutrition screening using Mid-Upper Arm Circumference (MUAC) and oedema for acute malnutrition was conducted by sector partners for 140 children aged 6-59 months. Of the 140 children screened, the MUAC reading indicated that 11 were recorded in the red category, 23 in the yellow category and 106 in the green category. No case of oedema was reported in the five LGAs assessed.


Among the 140 children screened, 64 arrived from neighbouring countries (53 in Mobbar and 11 in Ngala); of all the 64 children measured; 51 were in green, 11 were in yellow and two were in the red category. All children found with acute malnutrition have been admitted to the treatment programme.

Please note, the data presented above are not surveillance

LGA	MUAC Categories								
	Green (≥12.5cm)		Yellow (11.5cm – 12.5cm)		Red (<11.5cm)		Total		
	Inaccessible	Accessible	Inaccessible	Accessible	Inaccessible	Accessible			
Bama	47	0	12	09	9	0	68		
Gwoza	5	0	0	0	0	0	5		
Mobbar	0	46	0	5	0	2	53		
Monguno	1	0	0	0	0	0	1		
Ngala	2	5	0	6	0	0	13		
Total	55	51	12	11	9	2	140		

results and should be interpreted with caution.







DISPLACEMENT BREAKDOWN — only the movements with 14 persons and above are listed below.

Arrival location			Movement location			Niconalis and a final distribution	
State	LGA	Ward	State	LGA	Ward	Number of individuals	
	Fufore	Beti	Adamawa	Yola South	Adarawo	26	
	Camb:	Gombi North	A damasa	Hong	Garaha	30	
	Gombi	Guyaku	Adamawa	Demsa	Demsa	37	
		Thilbang		Madagali	Pallam	34	
	llen -	Garaha	Adamawa	Gombi	Gombi South	29	
	Hong	Uba		Michika	Michika li	20	
			Borno	Askira/Uba	Wamdeo/Giwi	23	
		Madagali	Borno	Bama	Shehuri/Hausari/Mairi	33	
	Madagali	Pallam	Adamawa	Shelleng	Shelleng	27	
Adamawa		Babel	Borno	Gwoza	Gwoza Wakane/Bulabulin	20	
	Maiha	Sorau A	Adamawa	Yola North	Nassarawo	16	
		Michika li		Madagali	Wagga	37	
		Moda/Dlaka/Ghenjuwa		Yola North	Jambutu	15	
	Michika	Madzi	Adamawa	Gombi	Gabun	24	
				Yola South	Bole Yolde Pate	27	
		Garta/Ghunchi		Michika	Michika li	36	
	Mubi North	Vimtim	Borno	Askira/Uba	Mussa	21	
		Song Waje	Adamawa	Fufore	Pariya	25	
	Song	Zumo		Mubi North	Betso	18	
	Yola South	Adarawo	Adamawa	Fufore	Gurin	14	
	Mayo – Belwa	Mayo Farang	Adamawa	Mayo-Belwa	Mayo-Belwa	38	
	Lamurde	Lafiya	Adamawa	Lamurde	Waduku	63	
Borno		Chul/Rumirgo	Borno	Askira/Uba	Mussa	20	
		Zadawa/Hausari	Adamawa	Girei	Damare	30	
	Askira/Uba	Uba		Chibok	Korongilm	21	
		Wamdeo/Giwi	Borno	Askira/Uba	Mussa	45	
					Ngulde	23	
		Shehuri/Hausari/Mairi		Bama	Mbuliya/Goniri/Siraja	34	
			Borno		Yabiri Kura/Yabiri Gana/Chongolo	22	
	Bama				Gulumba/Jukkuri/Batra	15	
		Buduwa/Bula Chirabe			Dipchari/Jere/Dar-Jamal/Kotembe	34	
				Maiduguri	Maisandari	31	
	Biu	Zarawuyaku	Borno	Biu	Gur	16	
	Kaga	Benisheikh	Borno	Kaga	Afa/Dig/Maudori	18	
	Ngala	Ngala	Cameroon	Marwa	Fatakolo	41	
	Konduga	Auno/Chabbol	Borno	Magumeri	Magumeri	15	









